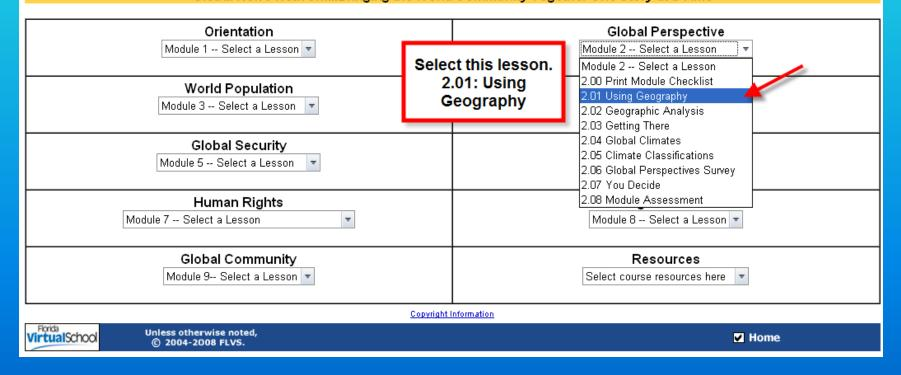
## **Global Studies**

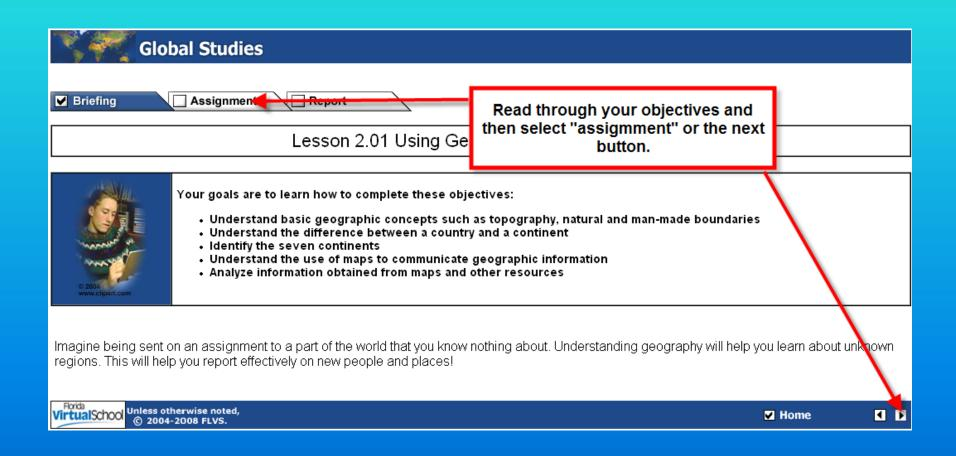
Mrs. Sage

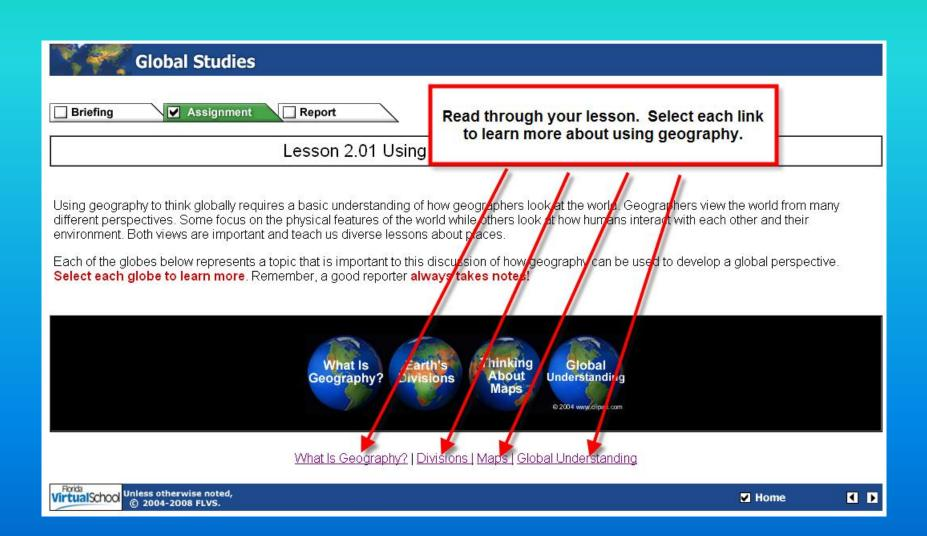
# Module 2, Lesson 2.01

**Global Studies** 









### Global Understanding

To understand our role in a global society it is also helpful to human environment. There is indeed a relationship between population. Often this relationship defines how this country i

After reading through the last link: act the Global Understanding: press the back ats of its arrow.

When you research countries and investigate their physical and cutural amensions, you can begin to understand the basic elements that define that country. Often it is difficult for some countries to understand the problems and challenges of other countries because they have no point of reference. If we can learn enough about other countries, we will have the opportunity to better understand their perspective and their perception of themselves in the world.

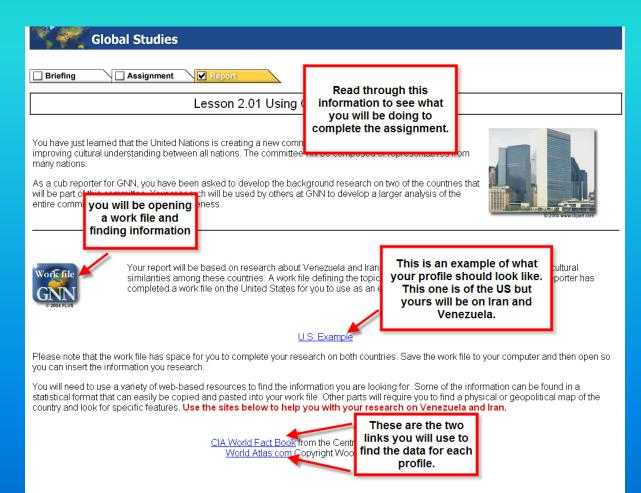
What Is Geography? | Divisions | Maps | Global Understanding

VirtualSchool

Unless otherwise noted, © 2004-2008 FLVS. 8 2004 www.clipart.com

Home

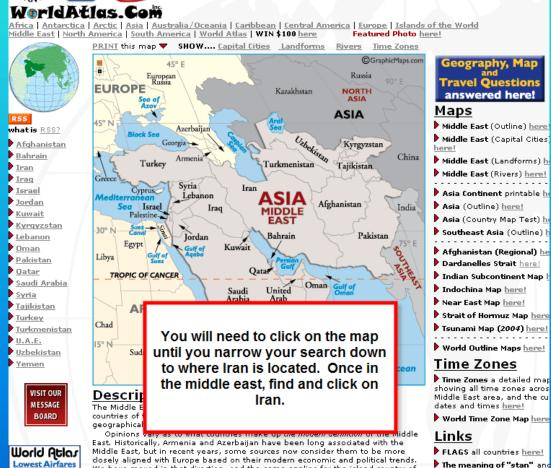
Global Studies	
Briefing Assignment Report Lesson 2.01 Using Geo	After reading through all links and returning to the main assignment page, select the "Report" tab or the next arrow.
Using geography to think globally requires a basic understanding of how ge different perspectives. Some focus on the physical features of the world whi environment. Both views are important and teach us diverse lessons about Each of the globes below represents a topic that is important to this discuss Select each globe to learn more. Remember, a good reporter always ta	le others look at how humans interact with each other and their places. sion of how geography can be used to develop a global perspective.
What Is Geography? Earth's Divisions	Thinking About Maps 2004 www.dlpat.com
What Is Geography?   Divisions	:   <u>Maps   Global Understanding</u>
VirtualSchool Unless otherwise noted, © 2004-2008 FLVS.	V Home 🔍 🕨



Once you have completed your research on the two countries, you will be asked to submit a copy of your work file to your instructor. Please note

Lesson 2.01 Using Geograph This is the first pa Iran			
Research Topics		will start with Iran.	
	Suggested Base	rce: CIA World Fact Book, World	
Location Information	Atlas.com	ICE. CIA WUITU FACI DUUK, WUITU	
On which continent is this country located?	Asia		
In which hemisphere is this country located (northern or southern)?			
What are the general geographic coordinates (latitude and longitude) o this country?	f		
What is the name of the capital?			
Notable Physical Features	Suggested Resou Atlas.com	rce: CIA World Fact Book, World	
Identify by name the largest river in the country.			
Identify by name the dominant mountain ranges.			
Identify by name any large lakes or inland seas within this country.			
Describe at least one physical dimension about the country that makes it unique.			
Geo-political/human Dimensions	Suggested Resou	rce: CIA World Fact Book	
What % of population lives below the poverty line?			
What is the approximate number of Internet users for this country?			
What are the two most dominant religions?			
What type of political system does this country have?			



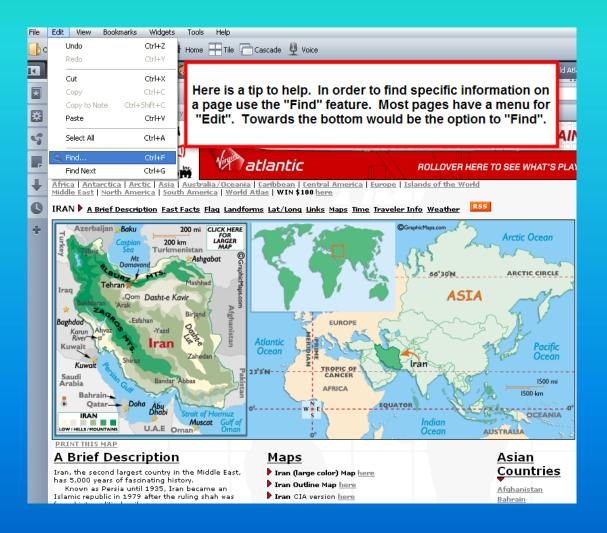


We have moved in that direction, and the same applies for the island country of

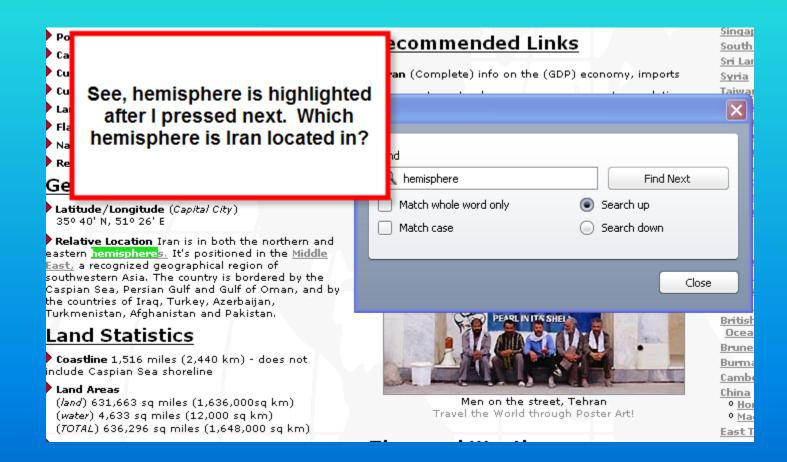
**Best Hotel** 

The meaning of "stan" and untry name definitions he



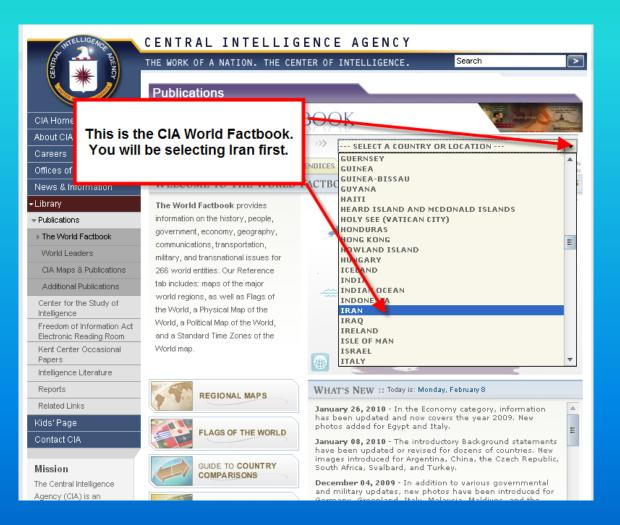




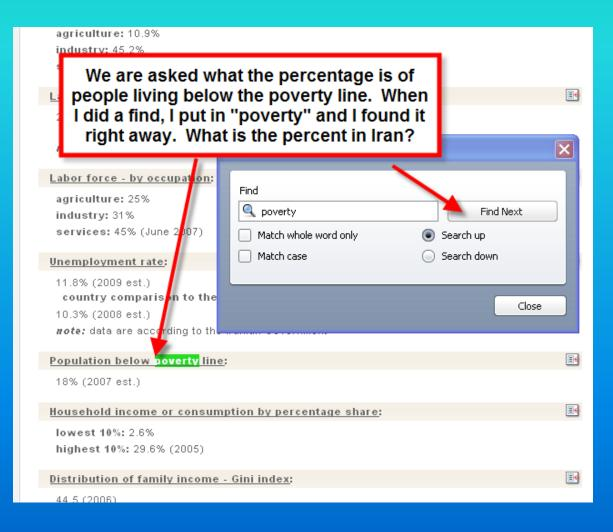


#### Lesson 2.01 Using Geography Work File

		ran		
Research Topics Location Information On which continent is this country located? In which hemisphere is this country located (northern or southern)?		Findings Suggested Resource: CIA World Fact Book, World Atlas.com Asia		
				What are the general ge coordinates (latitude and this country? What is the name of the <b>Notable Physical Featu</b> Identify by name the larg
		the country. Identify by name the dor	the CIA	Human Dimensions, open up World Factbook. That is the Ier link from the lesson.
the country. Identify by name the dor mountain ranges. Identify by name any la	the CIA oth	World Factbook. That is the		
the country. Identify by name the dor mountain ranges. Identify by name any la inland seas within this of Describe at least one ph dimension about the cou makes it unique.	the CIA oth ge lakes or ountry. ysical untry that	World Factbook. That is the er link from the lesson.		
the country. Identify by name the dor mountain ranges. Identify by name any lat inland seas within this count Describe at least one ph dimension about the count makes it unique. Geo-political/human Di	the CIA oth ge lakes or ountry. ysical untry that imensions	World Factbook. That is the		
the country. Identify by name the dor mountain ranges. Identify by name any la inland seas within this of Describe at least one ph dimension about the cou makes it unique.	the CIA oth ge lakes or ountry. ysical untry that imensions	World Factbook. That is the er link from the lesson.		
the country. Identify by name the dor mountain ranges. Identify by name any lay inland seas within this of Describe at least one ph dimension about the count makes it unique. <b>Geo-political/human D</b> i What % of population liv poverty line? What is the approximate Internet users for this co	the CIA oth oth ge lakes or ountry. ysical untry that imensions res below the number of untry?	World Factbook. That is the er link from the lesson.		
the country. Identify by name the dor mountain ranges. Identify by name any lay inland seas within this of Describe at least one ph dimension about the count makes it unique. <b>Geo-political/human D</b> i What % of population liv poverty line?	the CIA oth oth ge lakes or ountry. ysical untry that imensions res below the enumber of untry? lominant	World Factbook. That is the er link from the lesson.		







	Ven	ezuela 🔫 🚬		
Research Topics		Findinge		
Location Information	Once you fill in all of the data for Ira			
On which continent is this cou located?	information for Venezuela as well.			
In which hemisphere is this co located (northern or southern				
What are the general geograp				
coordinates (latitude and long this country?	itude) of			
What is the name of the capita	al?			
Notable Physical Features		Suggested Resource: CIA World Fact Book, World Atlas.com		
Identify by name the largest ri the country.	ver in			
Identify by name the dominar mountain ranges.	nt			
dentify by name any large lakes or nland seas within this country.				
Describe at least one physica dimension about the country t makes it unique.				
Geo-political/human Dimensions		Suggested Resource: CIA World Fact Book		
What % of population lives be poverty line?				
What is the approximate number of Internet users for this country?				
What are the two most domin religions?	ant			
What type of political system of this country have?	does			

Lessons Course Information Assessments Gradebook Email Discussion Groups ChatRoom	Florida VirtualSchool User: gabrielle blue In Course: Global Studies V8 (21 Instructor: Mrs. Amber Sage Use this feature to help you keep	"Assessments' 2.01 assignme work. You car	ent and subm	c on the it your aste or
Whiteboard My Folders	ltem		Due	# Submitted / Submissions Allowed
Students	Assignment: <u>2.01 Using Geograp</u> Assignment: <u>2.03 Getting There</u>	ohy A	Submitted Submitted	1 / Unlimited 1 / Unlimited
Technical Support	Worksheet: 2.04 Global Climates	<u>8</u>	Not submitted	0/2
Announcements	Worksheet: 2.06 Global Perspec	<u>tives Survey</u>	Not submitted	0 / 5 None / Unlimited
Other Courses Logoff	Assignment: 2.07 You Decide Worksheet: 2.08 Module Quiz		Not submitted	0/2
Web 2.0 Tools	Worksheet: <u>3.01 Six Billion and P</u>	Counting	Not submitted	0/2
	Exam: <u>3.02 Using Demographics</u>		N/A	0/1
	Worksheet: <u>3.03 Listen Up</u>		Not submitted	0/2
	Assignment: 3.04 What's Your S	hoe Size?	Not submitted	None / Unlimited

 This is such a great exercise because you really get an idea of how much information is out there for all of these countries. Looking at data can help explain what makes up a country, why they are they way they are. Thank you for working had and remember to stay in touch! Mrs. Amber Sage Global Studies Instructor Florida Virtual School Email: ASage3@learn.flvs.net Office: 239-443-5331 Appointment: http://tiny.cc/sage\_globalstudies